

Telephone: (091) 509000 Fax: (091) 509010

Part of Public Road Total Area to be Acquired



Project Ireland



An Roinn Iompair Department of Transport

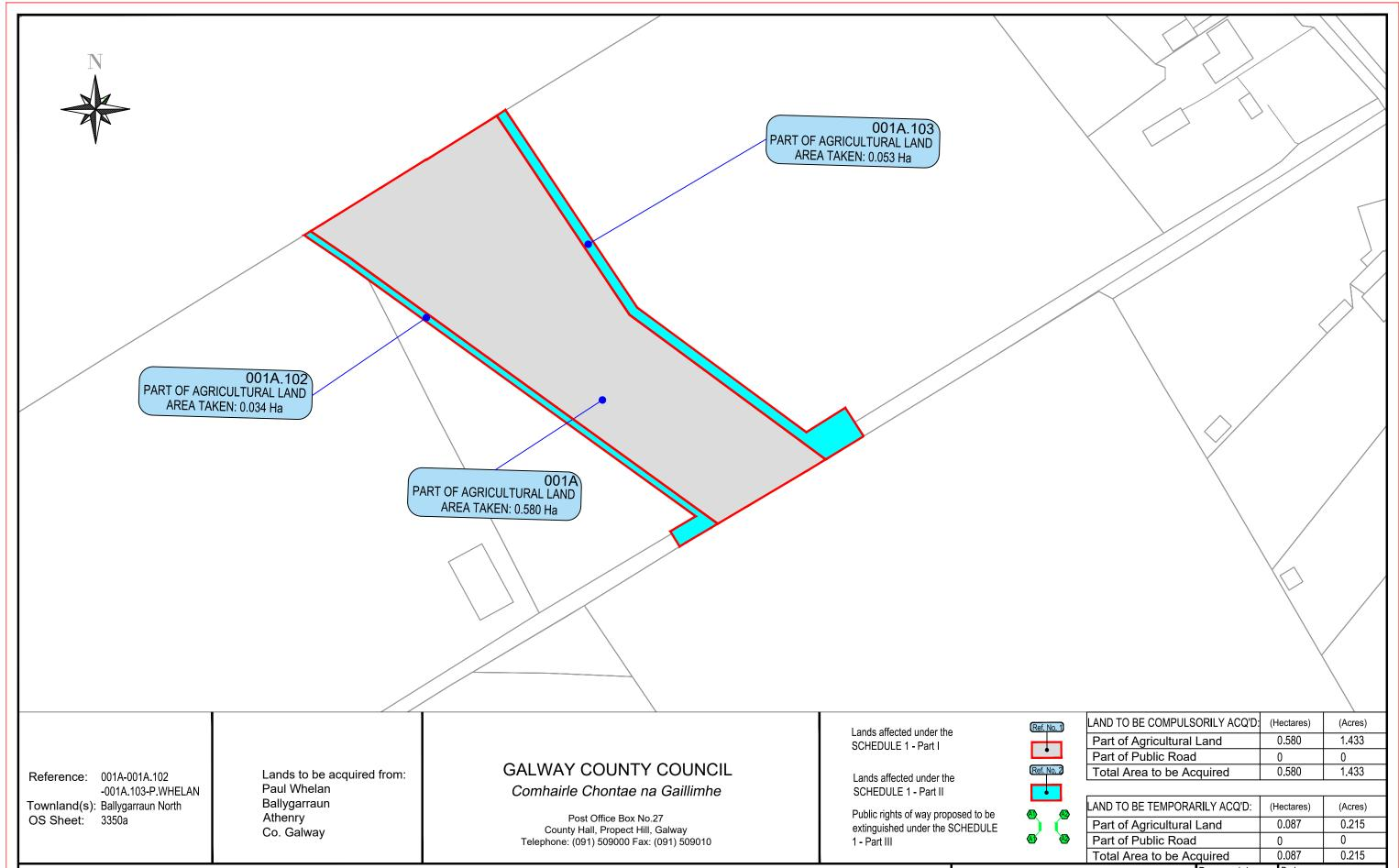




cludes Ordnance Survey Ireland data reproduced under OSi Project: Licence number 2010/15CCMA/Galway County Council. Unauthorised reproduction infringes Ordnance Survey Ireland and Government of Ireland copyright. © Ordnance Survey Ireland, 2010.

© Ordnance Survey Ireland. All rights reserved. Licence number 2010/15CCMA/Galway County Council.

Acquired			0.003	0.203
	Prepared by:		Date: NOVEMBER-2022	
	D.Q			
	Checked by: S.B		Scale:	
			1:100	
	Approved by: S.B		Drawing ANRR—,	No. ACQ-001 NO-001 101







An Roinn Iompair
Department of Transport

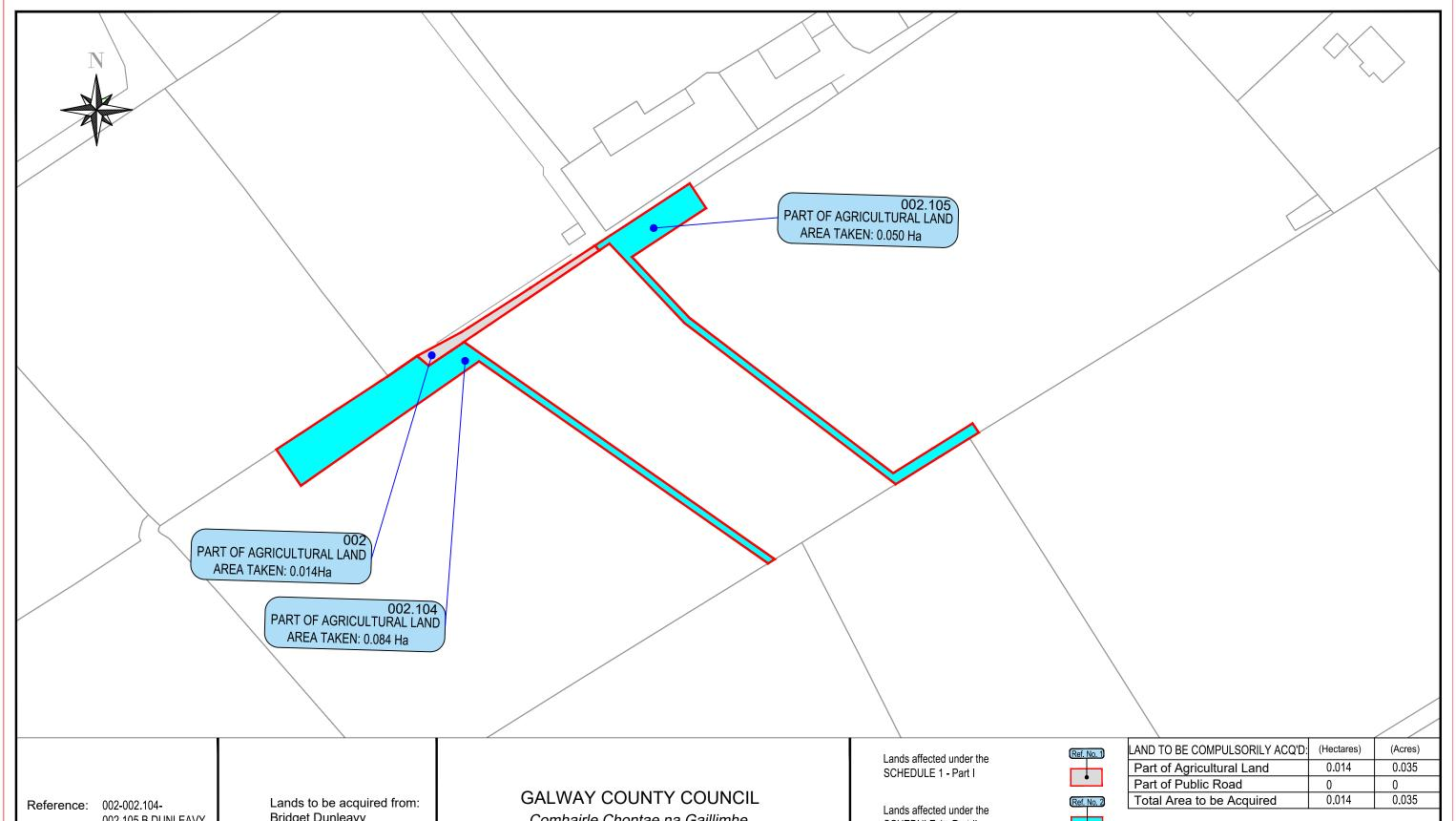




ncludes Ordnance Survey Ireland data reproduced under OSi Project: Licence number 2010/15CCMA/Galway County Council. Unauthorised reproduction infringes Ordnance Survey Ireland and Government of Ireland copyright.
© Ordnance Survey Ireland, 2010.

 $\hbox{$@$ Ordnance Survey Ireland. All rights reserved. Licence}\\$ number 2010/15CCMA/Galway County Council.

Acquired		0.087		0.215	
	Prepared by:		Date:		
	D.Q		NOVEMBER-2022		
	Checked by:		Scale:		
1	S.B		1:100	0	
	Approved by: S.B		Drawing ANRR-AC -001A.10	No. CQ-001A 02-001A.103	



002.105 B.DUNLEAVY

Townland(s): Ballygarraun North

OS Sheet: 3350a

Bridget Dunleavy Ballygarraun North

Athenry Co. Galway Comhairle Chontae na Gaillimhe

Post Office Box No.27 County Hall, Propect Hill, Galway Telephone: (091) 509000 Fax: (091) 509010 SCHEDULE 1 - Part II

Public right of way proposed to be extinguished under the SCHEDULE 1 - Part III



LAND TO BE TEMPORARILY ACQ'D:	(Hectares)	(Acres)	
Part of Agricultural Land	0.134	0.331	_
Part of Public Road	0	0	_
Total Area to be Acquired	0.134	0.331	



Tionscadal Éireann Project Ireland



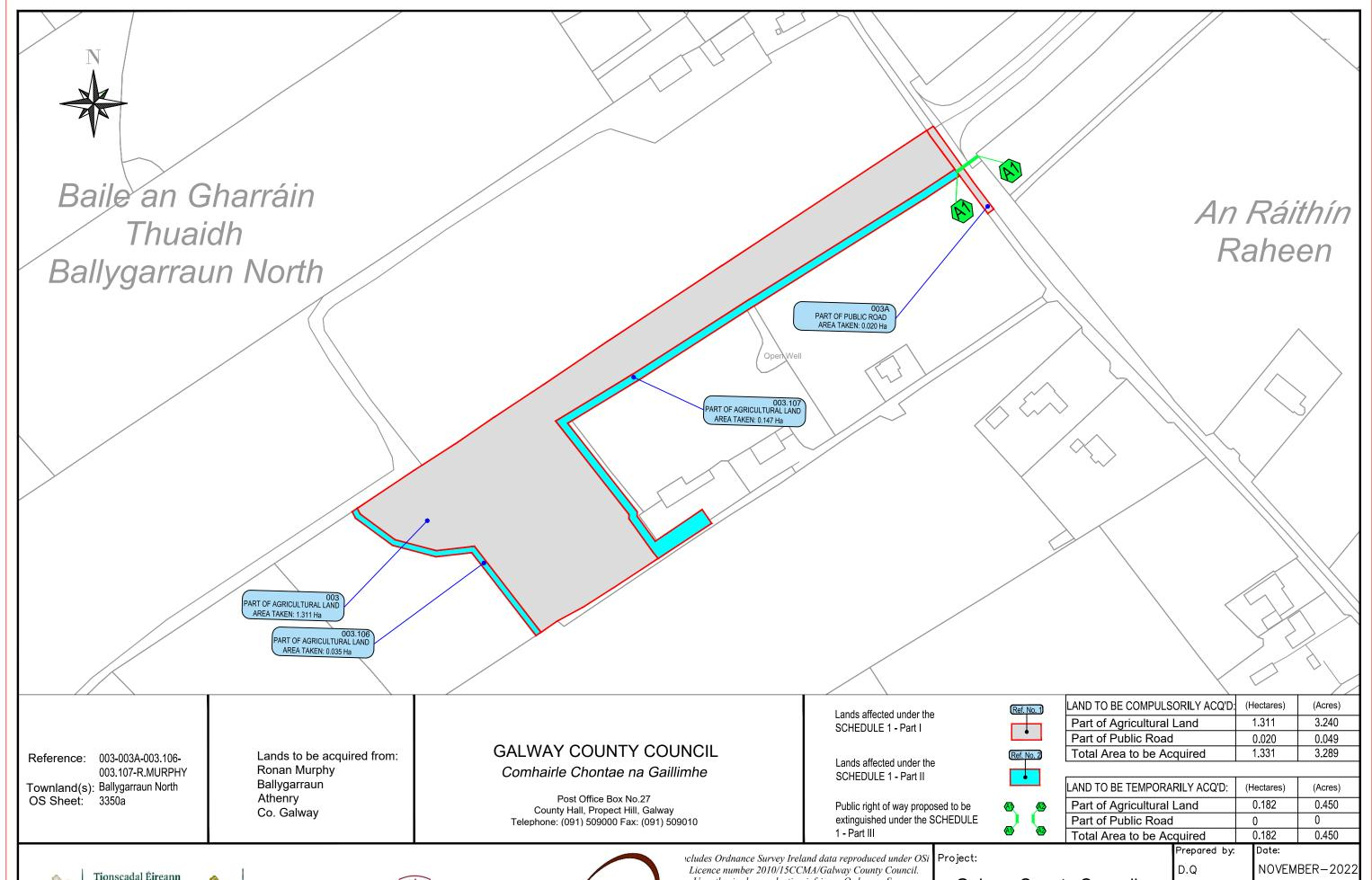
An Roinn Iompair Department of Transport



ncludes Ordnance Survey Ireland data reproduced under OSi Project: Licence number 2010/15CCMA/Galway County Council. Unauthorised reproduction infringes Ordnance Survey Ireland and Government of Ireland copyright.
© Ordnance Survey Ireland, 2010.

© Ordnance Survey Ireland. All rights reserved. Licence number 2010/15CCMA/Galway County Council.

Acquired			0.134	0.001
	Prepared by:		Date:	
	D.Q		NOVEMBER-2022	
	Checked by:		Scale:	
	S.B		1:100	0
	Approved by: S.B			No. ACQ-002 4-002 105







An Roinn Iompair Department of Transport



ALWIY

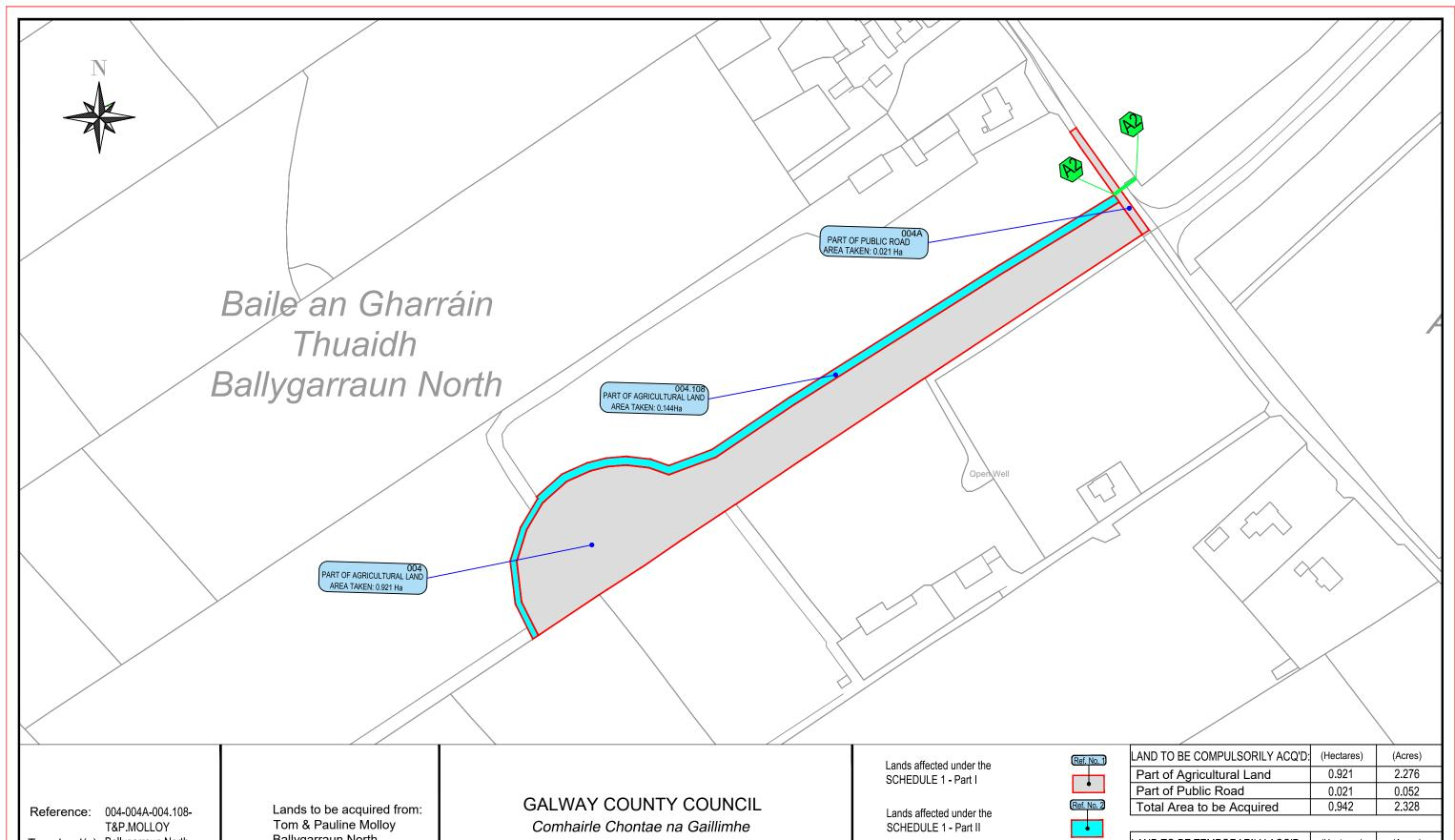
NATIONAL ROADS

veludes Ordnance
Licence number
Unauthorised
Ireland ar

cludes Ordnance Survey Ireland data reproduced under OS Licence number 2010/15CCMA/Galway County Council. Unauthorised reproduction infringes Ordnance Survey Ireland and Government of Ireland copyright. © Ordnance Survey Ireland, 2010.

© Ordnance Survey Ireland. All rights reserved. Licence number 2010/15CCMA/Galway County Council.

Galway County Council
Athenry Northern Ring Road



Townland(s): Ballygarraun North

OS Sheet: 3350a

Ballygarraun North Athenry

Post Office Box No.27 County Hall, Propect Hill, Galway Telephone: (091) 509000 Fax: (091) 509010

Public right of way proposed to be extinguished under the SCHEDULE 1 - Part III



LAND TO BE TEMPORARILY ACQ'D:	(Hectares)	(Acres)
Part of Agricultural Land	0.144	0.356
Part of Public Road	0	0
Total Area to be Acquired	0.144	0.356





An Roinn Iompair Department of Transport

Co. Galway





Includes Ordnance Survey Ireland data reproduced under OSi Licence number 2010/15CCMA/Galway County Council. Unauthorised reproduction infringes Ordnance Survey Ireland and Government of Ireland copyright. © Ordnance Survey Ireland, 2010.

© Ordnance Survey Ireland. All rights reserved. Licence number 2010/15CCMA/Galway County Council.

О,		in	ct:
	U	15	<i>-</i> L.

Acquired		0.144	0.550		
	Prepared by: Date:				
D.Q Checked by: S.B			NOVEMBER-2022		
			Scale:		
		1:150			
	Approved by:		Drawing ANRR—	No. ACQ-004	
	S.B		-0.04	-0.04108	